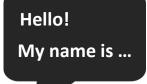
WELCOME TO THE WORKSHOP, LIC!

1. Turn on your camera.



2. Introduce yourself at arrival in the **Chat** PC: Alt + H | Mac: Command + Shift + H



3. This workshop is being recorded. ()

- 4. Need technical assistance? Reach out to Kyle Gorman.
- 5. Mute yourself while others speak.



6. One voice, one mic.





SAFETY & PUBLIC SPACE IMPROVEMENTS IN COURT SQUARE

Public Space Unit . February 2021



Agenda

Introductions

- Chat
- Live Poll

Presentation

Design Workshop

Breakout Sessions

Closing Conversation

- Workshop Summaries
- Next Steps
- Q & A

Introduction

DOT Queens Borough Commissioner's Office

DOT Public Space



DOT Public Space













DOT Public Space: 2020 Recovery Efforts













Open Streets: Play

Why Court Square?





Rebalancing for Pedestrians & Vehicles





Economic Recovery & Resilience

Live Poll

What is your primary mode of transport to/from Court Square?

December 2020 Virtual Workshops



DOT Public Realm Improvements in Long Island City



NYC DOT & the Public Realm in LIC








L-Space: Dutch Kills

44th Dr. StreetSeat



Weekend Walks: Vernon Blvd

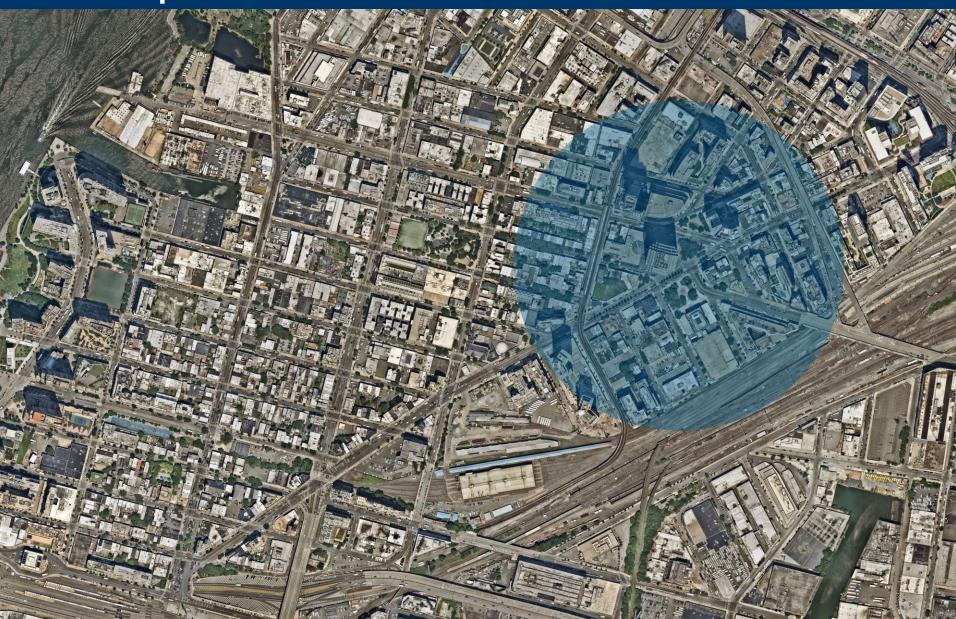


2020 Open Streets



NYC Open Restaurants

Court Square




Court Square & the Public Realm





nyc.gov/dot

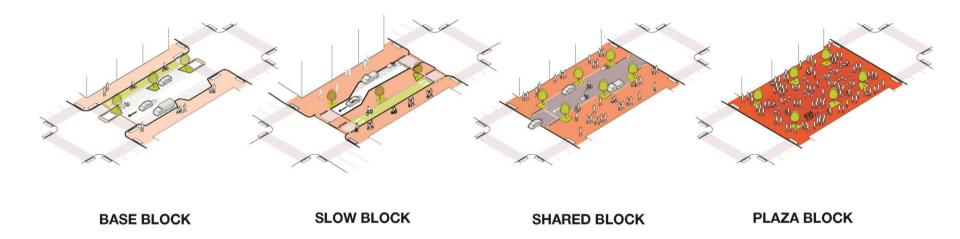
Court Square & the Public Realm



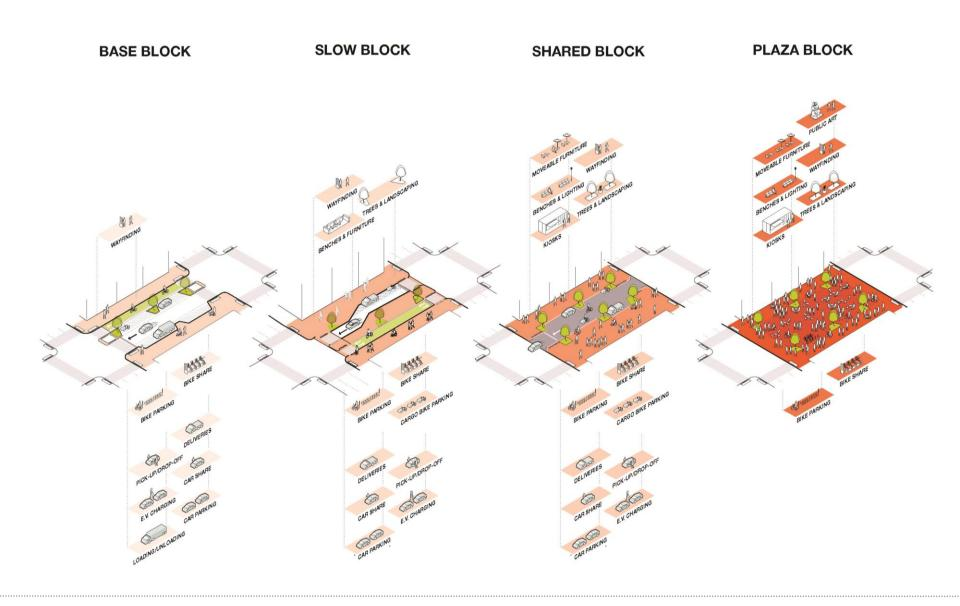
DOT's Public Space Toolkit



DOT's Public Space Toolkit



Toolkit



Community Outreach

Lessons Learned



2019 On-street Outreach

53 interactions

2 deployments on October 23 & 30, 2019



. Top Safety Concerns Reported _____

- 1. Vehicles failing to yield to pedestrians
- 2. Heavy vehicular traffic
- 3. Speeding vehicles
- 3. Vehicles illegally parked

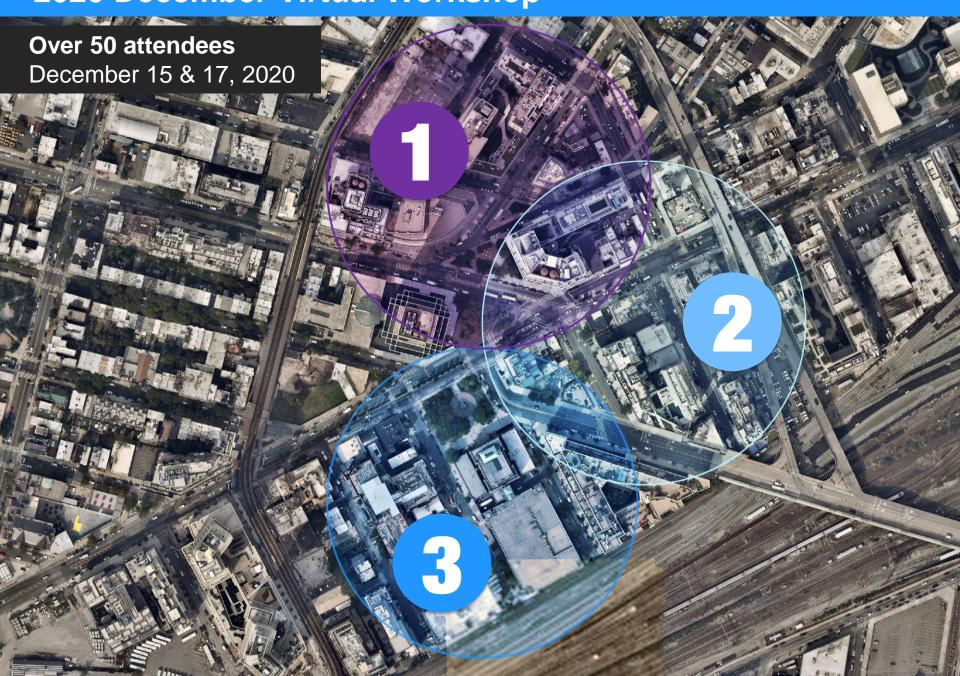


Top Improvements Requested

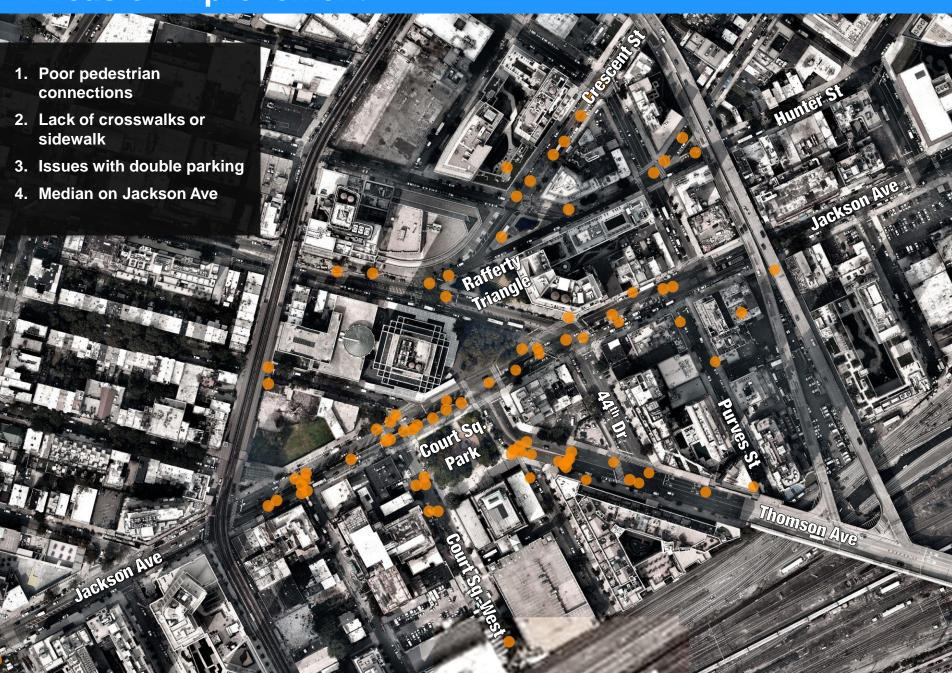
- 1. More pedestrian circulation space
- 2. More seating
- 2. More bike amenities



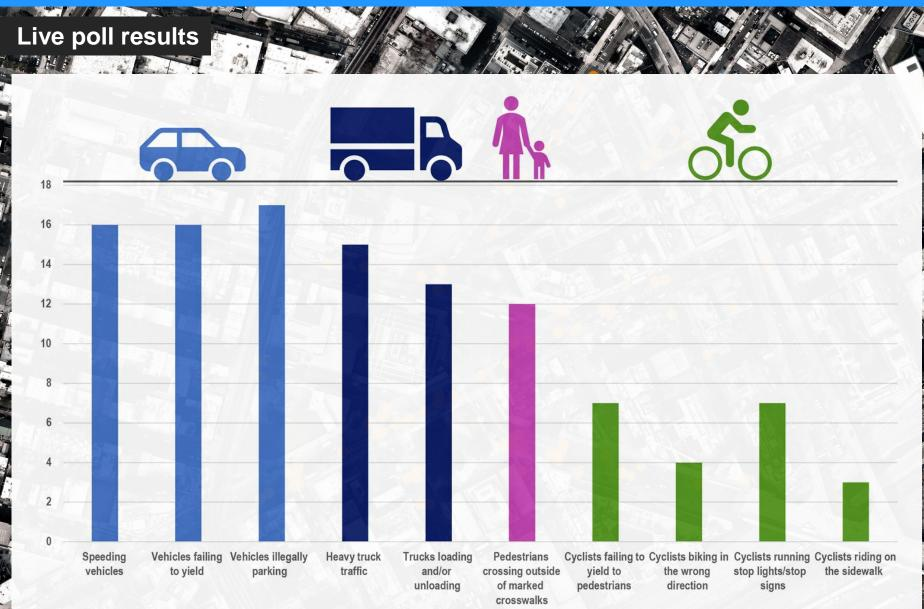
2020 December Virtual Workshop



Areas of Improvement



Areas of Improvement



Community Assets



Project Ideas 1. Better pedestrian crossings and connections. 2. Creating more pedestrian crossings through the median on Jackson Ave. 3. Expanding the public space around Court Sq. Park 4. Activating parking lots on **Dutch Kills** 5. Connecting Rafferty Triangle and the pedestrian triangle on Hunter St. 6. Pedestrianizing part of 45th Ave. 7. Public space improvements on Court Sq. West. 8. Expanding sidewalks on Jackson Ave.

Project Ideas Proposed at December Workshops 1. Expanding the public space around Court Sq. Park 2. Activating parking lots on **Dutch Kills** 3. Connecting Rafferty Triangle and the pedestrian triangle on Hunter St. 4. Pedestrianizing part of 45th Ave. 5. Public space improvements on Court Sq. West. 6. Expanding sidewalks on Jackson Ave.

NYC DOT's Near-Term Project Ideas

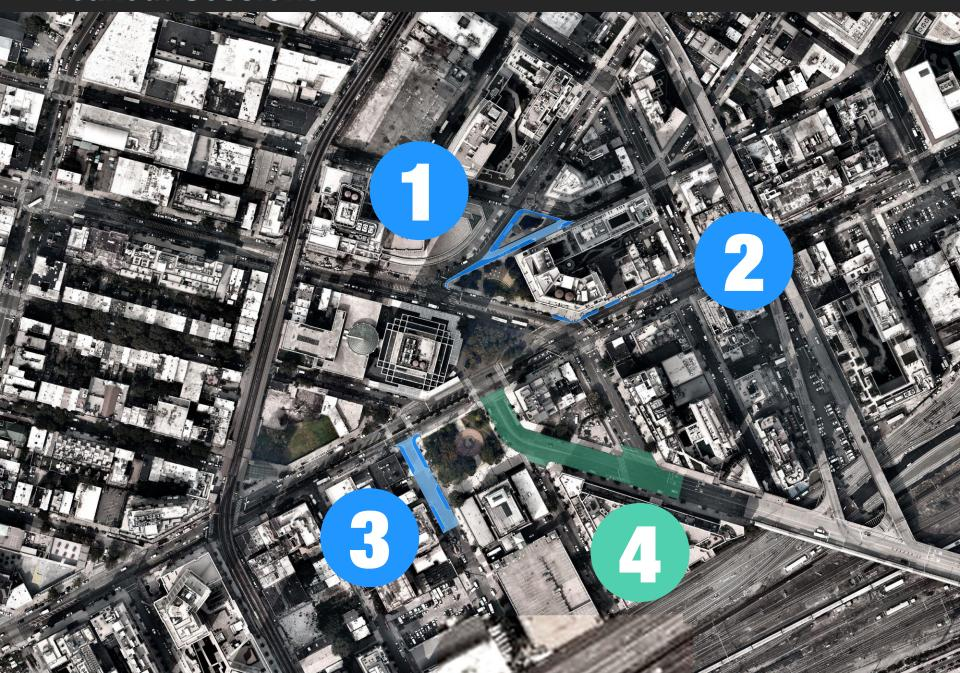


Design Concepts

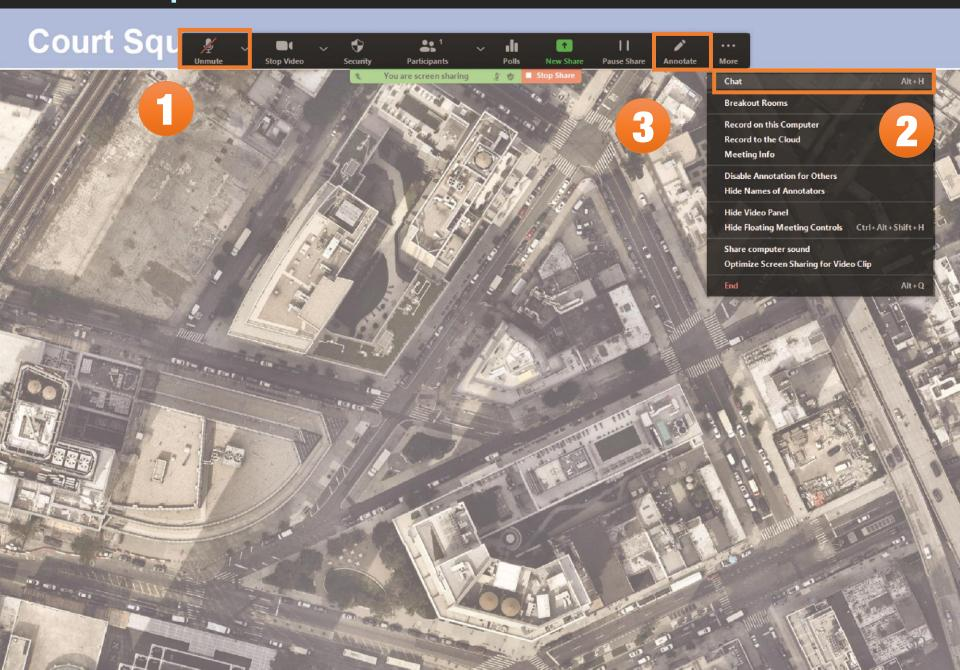
Breakout Sessions



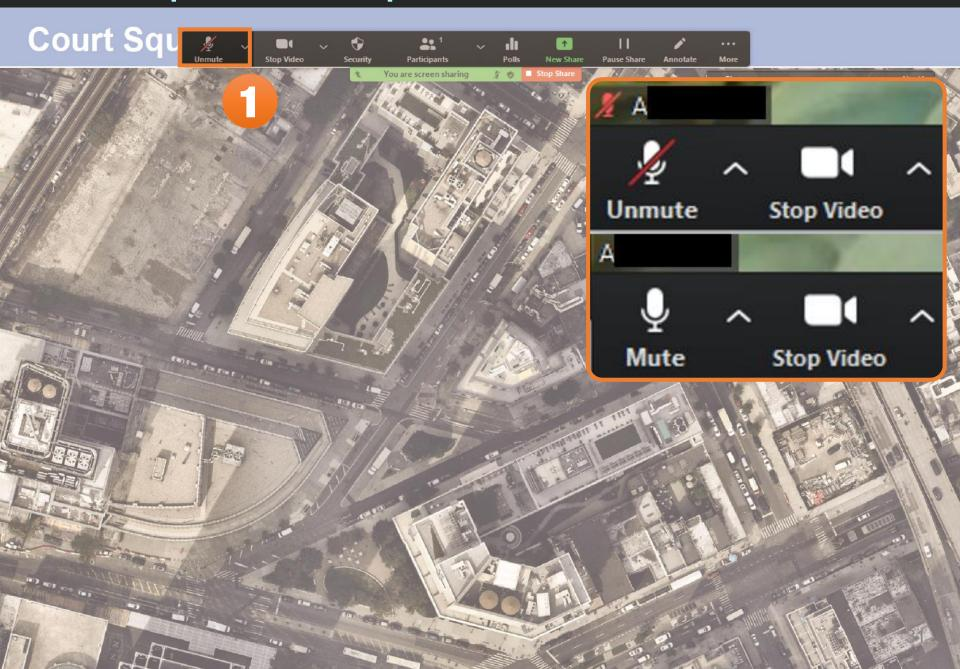
Breakout Sessions



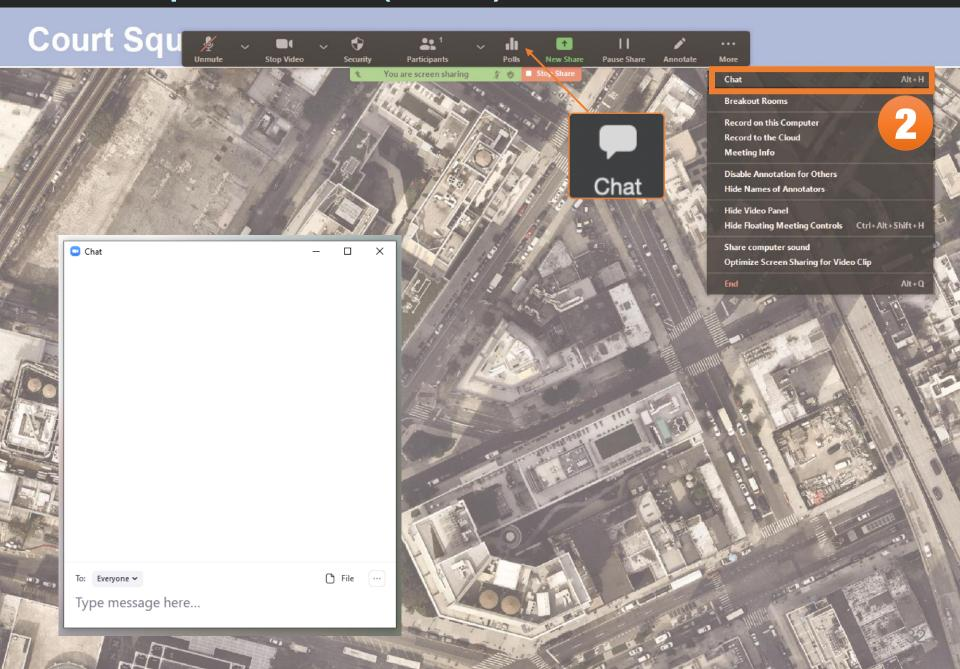
Workshop Tools



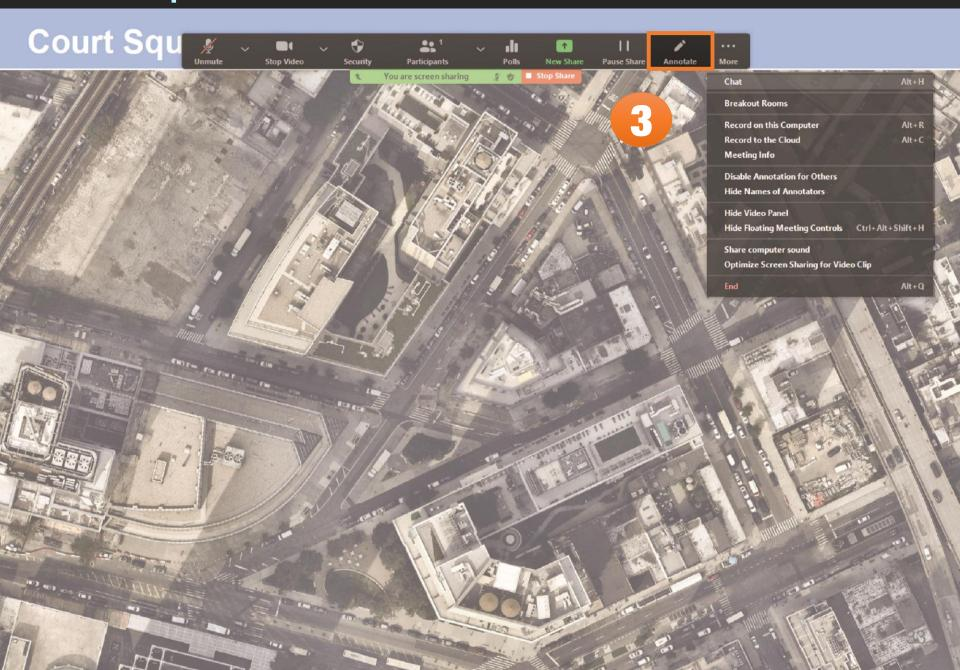
Workshop Tools: Microphone



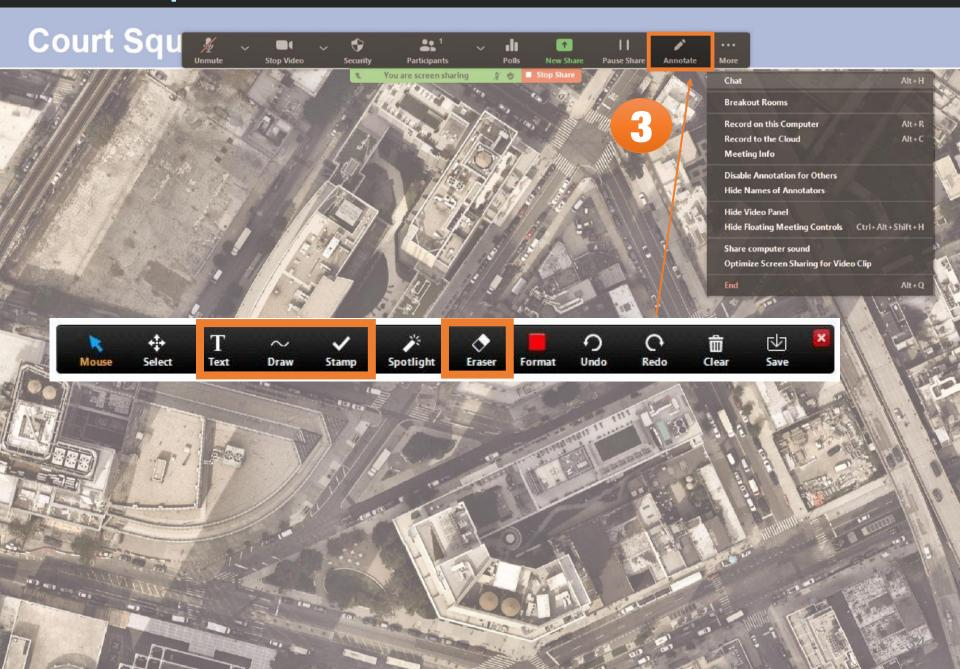
Workshop Tools: Chat (Alt + H)




Workshop Tools: Annotate



Workshop Tools: Annotate




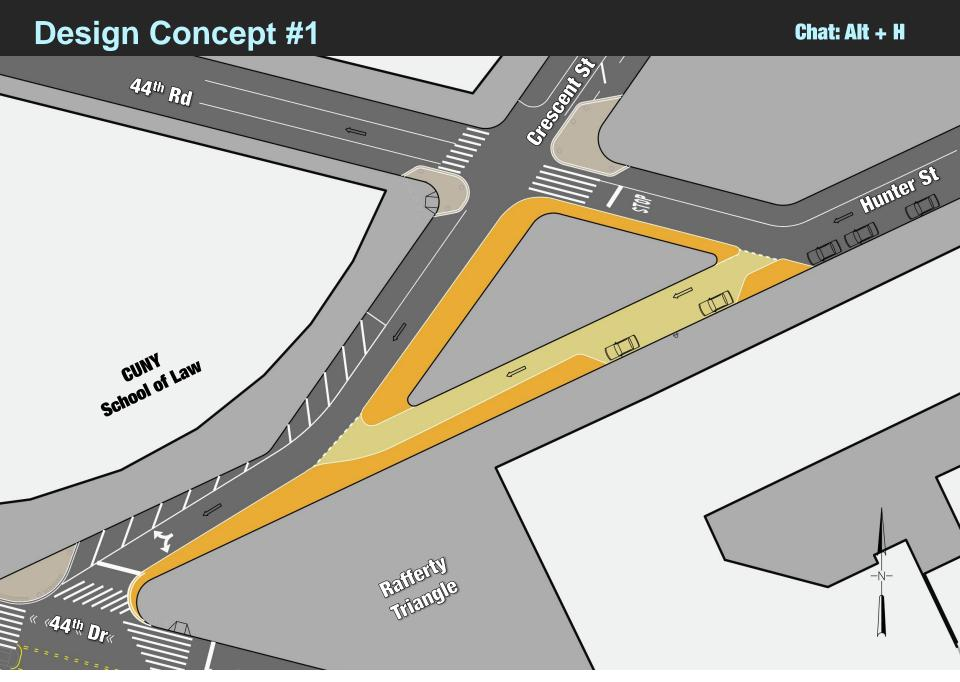
Public Space Toolkit



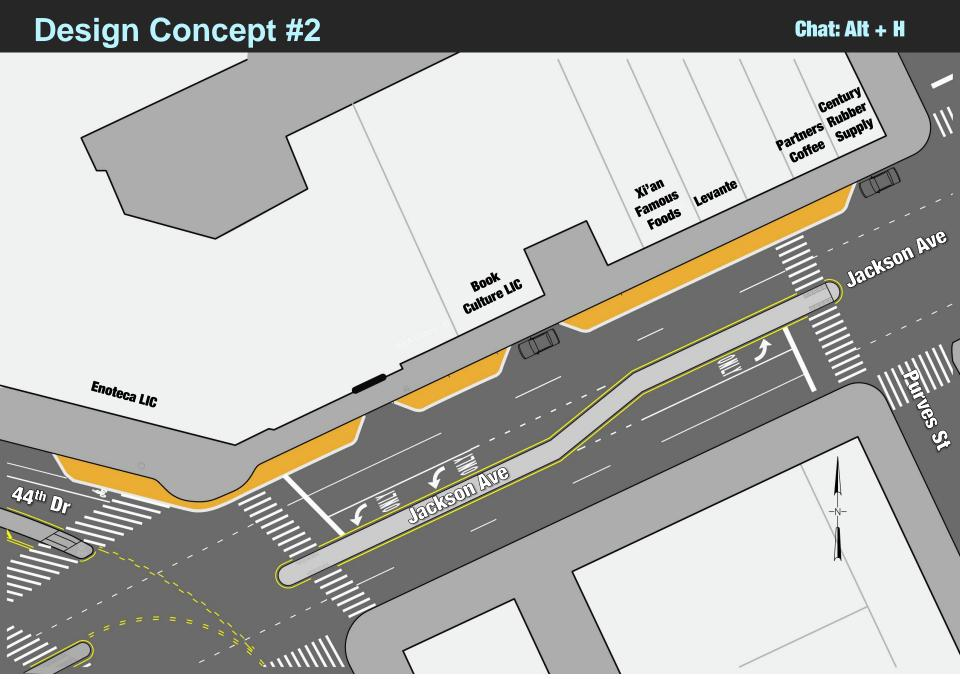
Design Concept #1


Chat: Alt + H

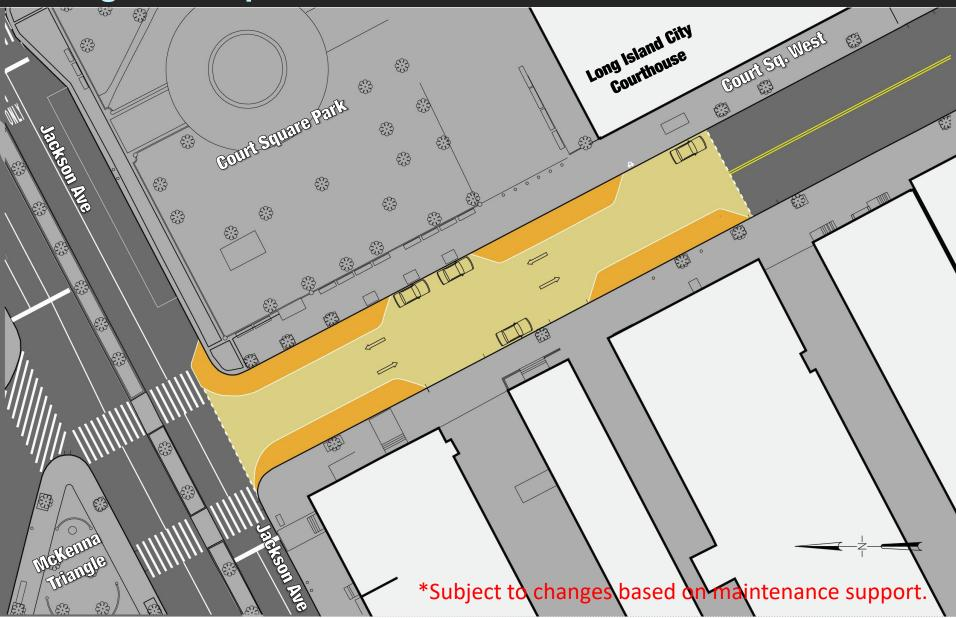




Design Concept #2 Chat: Alt + H Jackson Ave 44th Dr







Project Idea #4

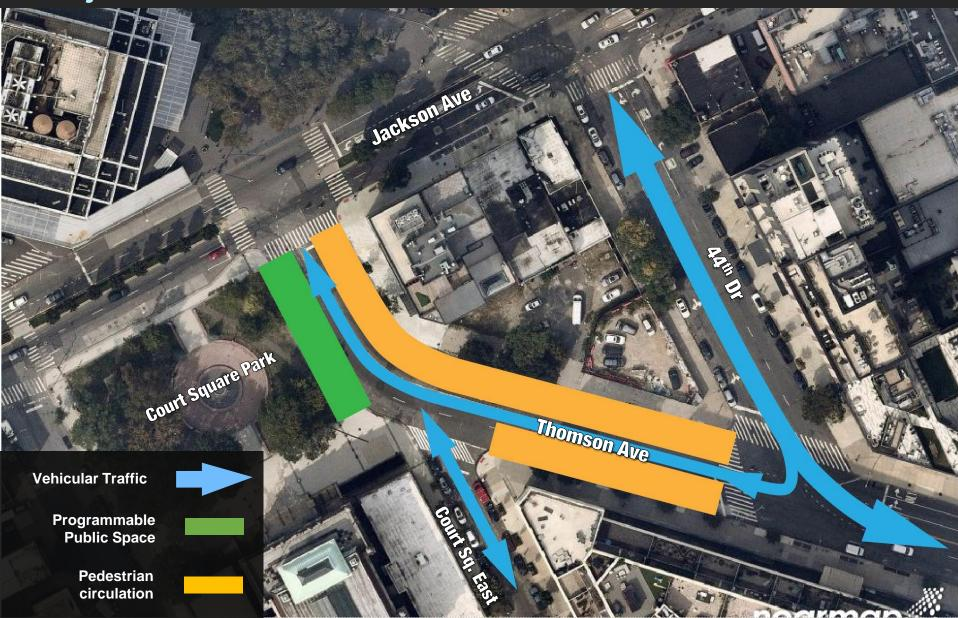
Chat: Alt + H



42

Project Idea #4

Chat: Alt + H



43

Closing Conversation



Workshop Summary



Next Steps

2021

- January- February 2021: Virtual design workshops: Conceptual design proposals
 - Tomorrow: 2nd Workshop at 12 PM
- March 2021: CB2 Meeting: Presentation of design proposals
- Late Spring Summer 2021: Implementation of interim improvements

Q & A

Thank you!











NYC DOT